79-83 Uxbridge Road, Slough

Ref: P/01303/018

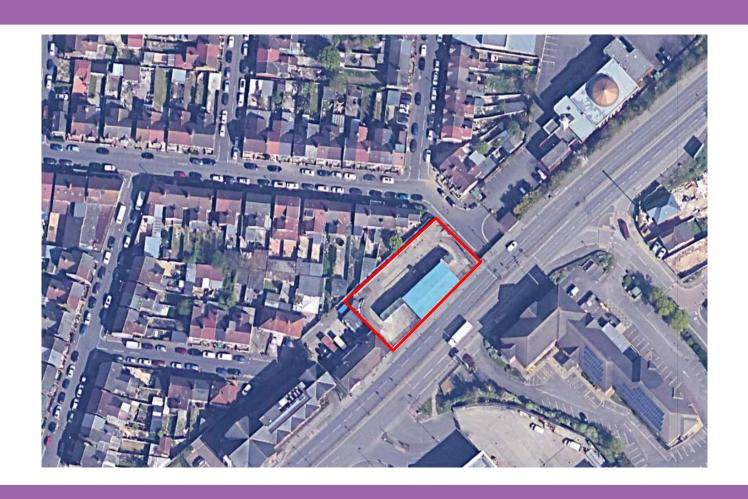


2 - Site location






3 - Aerial context





4 – Existing Site





5 – Slope to Diamond Road





6 – Access from Diamond Road





7 – Uxbridge Road Streetscene



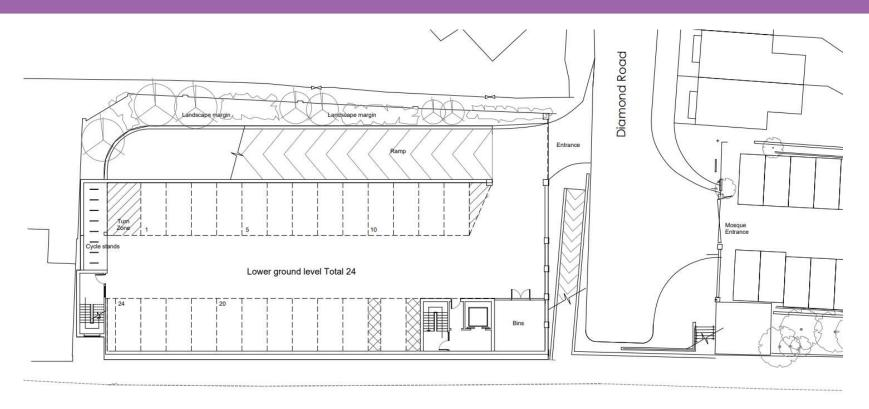


8 – Block Plan





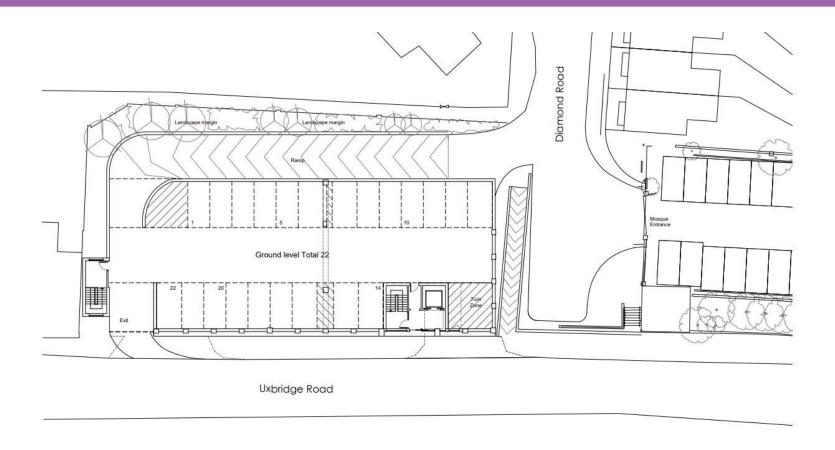
9 – Proposed lower ground floor



Uxbridge Road (at higher level)

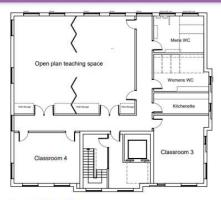


10 – Proposed ground floor

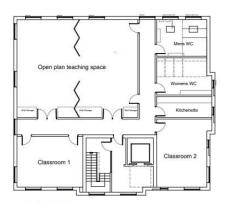




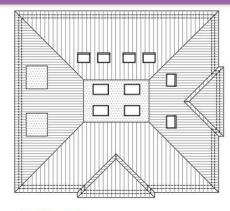
11- Proposed floor and roof plans



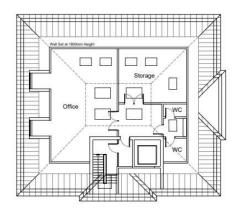
Second Floor Plan



First Floor Plan



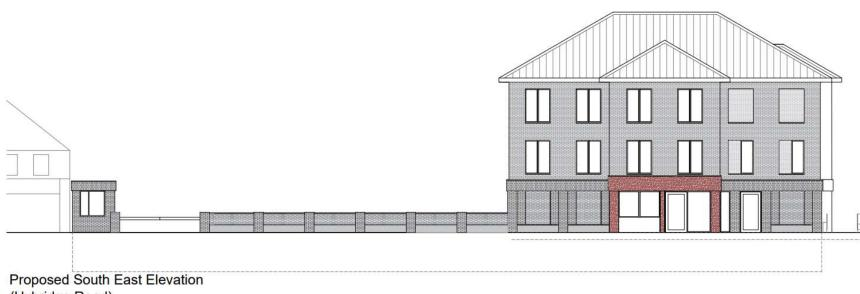
Third Floor Plan



Third Floor Plan



12- Proposed Uxbridge Road Elevation



(Uxbridge Road)



13- Proposed side elevation (Units 1 and 2)





14- Proposed Diamond Road elevation





15 – Proposed Side Elevation



